UC Davis San Francisco Estuary and Watershed Science

Title

Where Predators and Prey Meet: Anthropogenic Contact Points Between Fishes in a Freshwater Estuary

Permalink https://escholarship.org/uc/item/2dg499z4

Journal San Francisco Estuary and Watershed Science, 17(4)

ISSN 1546-2366

Authors

Lehman, Brendan M. Gary, Meagan P. Demetras, Nicholas <u>et al.</u>

Publication Date

2019

DOI

10.15447/sfews.2019v17iss4art3

License

https://creativecommons.org/licenses/by/4.0/ 4.0

Peer reviewed



POLICY AND PROGRAM ANALYSIS

Where Predators and Prey Meet: Anthropogenic Contact Points Between Fishes in a Freshwater Estuary

Brendan M. Lehman^{*1}, Meagan P. Gary¹, Nicholas J. Demetras¹, Cyril J. Michel¹

ABSTRACT

The Sacramento-San Joaquin Delta has been invaded by several species of non-native predatory fish that are presumed to be impeding native fish population recovery efforts. Since eradication of predators is unlikely, there is substantial interest in removing or altering manmade structures in the Delta that may exacerbate predation on native fish (contact points). It is presumed that these physical structures influence predator-prey dynamics, but how habitat features influence species interactions is poorly understood, and physical structures in the Delta that could be remediated to benefit native fish have not been inventoried completely. To inform future research efforts, we reviewed literature that focused on determining the effects of predator-prey interactions between fish, based on contact points that are commonly found in the Delta. We also performed a geospatial analysis to determine the extent of potential contact points in the Delta. We found

SFEWS Volume 17 | Issue 4 | Article 1

https://doi.org/10.15447/sfews.2019v17iss4art4

- * Corresponding author: *brendan.lehman@noaa.gov*
- 1 University of California, Santa Cruz Affiliated with Southwest Fisheries Science Center National Marine Fisheries Service National Oceanic and Atmospheric Administration Santa Cruz, California 95060 USA

that the effects of submerged aquatic vegetation (SAV) and artificial illumination are well studied and documented to influence predation in other freshwater systems worldwide. Conversely, other common structures in the Delta-such as docks, pilings, woody debris, revetment, and water diversions-did not have the same breadth of research. In the Delta, the spatial extent of the different types of contact points differed considerably. For example, 22% of the Delta water surface area is occupied by SAV, whereas docks only cover 0.44%. Our conclusion, based on both the literature review and spatial analysis, is that the effects of SAV and artificial illumination on predation warrant the most immediate future investigation in the Delta.

KEY WORDS

predator, prey, light, aquatic vegetation, dock, riprap, habitat, river, estuary

INTRODUCTION

Human development in the 19th and 20th century has significantly altered the landscape in which wild organisms interact with each other (Dudgeon et al. 2006). In particular, freshwater ecosystems have been dramatically altered by anthropogenic activities such as dam construction, water diversions, revetment, shoreline development, and dredging (Meybeck 2003). It is important to understand how these changes affect aquatic predator-prey interactions, especially with the proliferation of invasive species where natives may not be adapted to predation pressures.

Physical habitat alterations can become points of contact between predators and prey that either concentrate fish or influence the outcome of their interactions. These "contact points" can take many shapes and forms: they can be nearly continuously distributed (such as submerged aquatic vegetation [SAV]), discretely spaced (docks), or fall somewhere in-between (artificial lighting). These changes in habitat structure can influence the interaction between organisms in different ways. For example, manmade structures like docks may aggregate predators (Barwick et al. 2004) whereas steep revetments minimize shallow water habitat that smaller fish can use as refuge from large predators (Tiffan et al. 2016). Artificial nighttime lighting may aggregate prey and increase predator efficiency (Becker et al. 2013) while invasive SAV may aggregate both predators and prey into the same areas (Annett 1998).

There is vast potential to remove or modify contact points in freshwater systems to decrease predator-prey interactions and, ultimately, increase survival of imperiled organisms. However, to focus resources most effectively, we must understand (1) the underlying mechanisms that mediate predator-prey interactions, (2) the magnitude to which different contact points affect predation rates, and (3) the abundance and distribution of contact points within areas where native fish prey may be present. This allows the types of contact points that warrant further study—and whose removal or alteration could ultimately yield the highest returns on investment—to be objectively prioritized

The Sacramento-San Joaquin Delta (the Delta) is a heavily modified tidal freshwater estuary in California. It is the nexus of the world's largest water distribution system and has been heavily altered by human activity. The Delta has experienced numerous aquatic species invasions, and several of its native fish populations are in decline (Brown and Michniuk 2007). The survival of juvenile native salmon that migrate through

and rear in the Delta is known to be much lower than other major US West Coast river systems (Buchanan et al. 2013; Michel et al. 2015; Perry et al. 2010). High abundance of non-native predatory fish such as Striped Bass (Morone saxatilis), Largemouth Bass (Micropterus salmoides), and Channel Catfish (Ictalurus punctatus) is thought be an important contributor to the low salmon survival (Grossman 2016). Reducing the number of predatory fish has been proposed as a management option to benefit salmon, but to date, there are no proven tools available to control population in the Delta. Furthermore, removal of certain species such as Largemouth Bass or Striped Bass may be untenable because of their economic and cultural value for sport fishing. And the removal of native predatory species, such as Sacramento Pikeminnow (Ptychocheilus grandis) would raise an ethical dilemma. Therefore, there is considerable interest in reducing predation on juvenile salmon in the Delta by removing or modifying physical features that increase the localized spatial overlap between predators and prey.

To inform the direction of future research that could lead to new management tools, we reviewed studies in the scientific literature that investigated how different types of contact points influenced fish predation in freshwater and estuarine environments. When possible, we highlight findings that were specifically relevant to the predator or prey species that exist in the Delta. To evaluate the potential for contact point management options in California, we conducted a GIS analysis to calculate the distribution of several types of contact points for which there were publicly available data or that we could assess using satellite imagery. Our assessment indicates which contact points within the Delta may have the highest impact on predator-prey interactions based on the magnitude of their spatial extent, and can be used to guide for future research. Finally, we discuss the nature of established relationships between certain types of contact points and predation and highlight key knowledge gaps.

THE DYNAMICS OF CONTACT POINTS ON PREDATION

Freshwater ecosystems are heterogeneous and face unique and varying degrees of anthropogenic alterations. The purpose of this study was to understand the degree to which certain types of contact points influence fish predation, and the mechanisms driving these influences. The list of contact points we chose to examine is not comprehensive. Instead, we chose to focus on those that are either discrete physical features or disturbances that could be mechanically removed or modified to minimize their effect on fish. This exercise was not intended to provide novel solutions to remediate the unwanted effects of contact points, but to indentify gaps in knowledge that will inform future research efforts relevant to fisheries management in the Delta.

Contact Point Types

We grouped contact points into six categories: armored banks, SAV, artificial lighting, woody debris, scour holes, and water diversions. The Delta, like many watersheds, is channelized to both control floods and convey water. Natural meandering river channels have been straightened with raised earthen levees and reinforced with riprap. These armored banks can decrease the available shallow water refuge habitat for small fish while simultaneously providing a moderately complex habitat that is ideal for ambush predators such as Largemouth Bass (Tabor 2011).

Aside from the direct physical modifications associated with flood control (i.e., dams, levees, and revetment), water management practices that alter flows can have secondary effects, such as the proliferation of non-native SAV and decreases in woody debris. While aquatic vegetation and woody debris are not manmade structures, we chose to include them in this review because their distribution is heavily influenced by human activity. The wholesale elimination of non-native SAV and floating aquatic vegetation (FAV) from the Delta is unrealistic. But there are control programs already in place, tailored primarily to keep waterways open for boating, that vary in intensity and efficacy (Ta et al. 2017). Fish in the Delta are affected by large state and federal diversions that influence hydrodynamics and are suspected to create predation hot-spots. But these types of diversions were not included in this review because their effects go far beyond their discrete physical presence and are already the subject of much research in the Delta. We focused our review on smaller diversion pipe structures and the influence their presence may have on species interactions. Small, unscreened intake and outfall pipes are ubiquitous throughout the Delta, yet have received limited research attention.

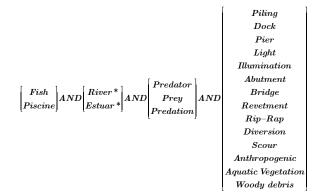
Dredging river channels directly changes the shape of underwater habitat. The modification of river flows associated with dams and diversions can also influence riverbed scouring. Bathymetric features such as scour holes can aggregate fish or alter hydrodynamics in ways that favor predators (Kinzli and Myrick 2010).

Docks, piles, and bridges are discrete structures that influence interactions between predatory fish and their prey. The effects of these structures can be compounding: they can disrupt or delay movements of migratory species such as salmon while simultaneously aggregating predators (Moore et al. 2013).

Finally, man-made nighttime lighting is ubiquitous in many rivers and estuaries as a result of shoreline development, boating navigation, and docks. Although artificial lighting is not a physical object that organisms must navigate, it is a physical habitat disturbance, and the change in natural light cycles within associated aquatic environments is meaningful to fish (Nightingale et al. 2006).

Literature Search

We collected peer-reviewed articles and select gray literature by searching the online databases Web of Science (WOS; *https://www. webofknowledge.com*) and Aquatic Sciences and Fisheries Abstracts (ASFA; *https://proquest. libguides.com/asfa*). Database searches in WOS and ASFA search the title and abstract for search terms. Our search was structured such that results included only publications that have at least one word from each set of search terms within the following brackets:



Where * denotes a wildcard symbol (e.g., "river" could return results for "riverine" or "river").

This process yielded 1,259 results from WOS and 830 results from ASFA for a combined total of 1,552 unique records. This library was then screened by two independent reviewers to determine if the title and abstract for each record was relevant to the research objective by meeting all three of the following inclusion criteria: The article (1) discussed fish on fish predation in freshwater, estuarine, or coastal marine environments; (2) discussed predationrelated topics in relation to physical habitat characteristics; and (3) focused on at least one of the following:

- Predator aggregations
- Prey aggregations
- Predator prey interactions
- Factors that affect predator feeding ability
- Factors that affect prey refuge/evasion capability

Information from articles was classified into categories based on which contact point type(s) the article addressed, and if it provided information on the effect of the contact point type(s) on predator aggregations, prey aggregations, prey vulnerability, predator efficiency, and/or predator/prey interactions. Within each relevant category subgroup (e.g., prey aggregations for contact point type "docks"), the information provided, if any, was classified using the following codes:

- **S** (Significant relationship based on statistical test)
- NS (Non-Significant relationship based on statistical test)
- **Q** (Quantitative or Qualitative relationship described using actual measurements, but not tested for statistical significance)
- P (Presumed relationship based on ancillary data, but no appropriate data or statistical test was provided)

The magnitude and direction of the relationship was recorded whenever available. Additionally, if new references found within articles during fulltext review met the inclusion criteria, they were added to the list of full-text articles for review. In total, 72 articles met our inclusion criteria and were fully reviewed by one of three independent reviewers.

RESULTS

The initial screening process excluded 1,480 articles from receiving a full review because they did not meet all three of the inclusion criteria. Most of the selected papers (n=72) focused on the influence of SAV (26%, n=19) or artificial light (18%, n=13) on predator-prey dynamics (Table 1). Twenty studies discussed a contact point that we could not categorize into larger distinct groups (e.g. jetties, weirs, shade, etc.) and were therefore excluded from the table. Of the 72 articles we reviewed, only 14 were published before the year 2000.

Submerged Aquatic Vegetation

Although our search was intended to capture studies that described all forms of aquatic vegetation, all of the relevant articles (n = 19) we found described the effects of SAV (living or simulated). The general consensus of the reviewed papers indicated that while SAV increased predator and prey aggregations, it generally decreased

Table 1 Predator-prey behavior and interaction by contact point type. Effect is ranked as S-significant relationship based on statistical test, NS-non-significant relationship based on statistical test, Q-relationship described quantitatively or qualitatively using actual measurements, but not tested for statistical significance, P- the authors presumed a relationship based on ancillary data, but no appropriate data or statistical test was provided. Studies including salmonids as prey in red.

Contact point	Predator aggregation	Prey aggregation	Predator–Prey interaction	Predator efficiency	Prey vulnerability S ^{3,10,17,36,39,40} P ^{5,12,15,18,38,41}	
Submerged aquatic vegetation	S ⁴ Q ¹⁴ P ⁵	S ^{4,8,36} Q ²⁷ P ⁵	S ^{3,4,8,12,17,18,} 38,39,40,47 Q ⁹ P ⁵	S ^{3,17,39,40} P ^{5,12,15,18,38,41}		
Artificial light S ^{1,7}		S ^{1,7,11,43,45} P ³²	S ^{1,11,28,29,34,43} P ^{23,32}	S ^{11,20,28,29,49} P ^{7,32}	S ¹¹ P ^{7,29,32,35}	
Docks and piers	S ^{1,6,19}	S ^{1,6,19,30,31,33,42}	P ^{1,6,19,30}	P ^{6,19,24,30}	P ^{6,19,24,30,33}	
Riprap	S ⁴⁶ P ^{26,44}	S ^{44,46,48}	P ^{22,26,46}	P ^{21,26,44}	P ^{21,26}	
Scour holes	P ^{2,25}	P ^{2,25}	P ^{2,25}	P ²⁵		
Diversions	S ³⁷ Q ¹³ P ¹⁶	S ¹⁶	P ³⁷ P ¹⁶	P ¹⁶	P ¹⁶	

a. Sources:

1 Able et al. (2013)	14 de Mutsert et al. (2017)
2 Allouche (2002)	15 Ferrari et al. (2014)
3 Anderson (1984)	16 Floyd et al. (2007)
4 Annett (1998)	17 Gotceitas and Colgan (1987)
5 Baras and Nindaba (1999)	18 Gregory (1996)
6 Barwick et al. (2004)	19 Grothues et al. (2016)
7 Becker et al. (2013)	20 Hansen et al. (2013)
8 Bettoli et al. (1992)	21 Heerhartz and Toft (2015)
9 Buckel and Stoner (2000)	22 Jorgensen et al. (2013)
10 Camp et al. (2012)	23 Kehayias et al. (2018)
11 Cerri (1983)	24 Kemp et al. (2005)
12 Chacin and Stallings (2016)	25 Kinzli and Myrick (2010)
13 de Mutsert and Cowan (2012)	26 Kornis et al. (2017)

predator prey interactions, predator efficiency, and prey vulnerability (Figures 1 and 2). Many of the authors suggested that predators are more efficient in a moderately complex environment (open spaces interspersed with patches of SAV) rather than in a highly complex environment (dense and widespread SAV) (Bettoli et al. 1992; Savino and Stein 1982). This indicates there may be a threshold above which a complex environment imparts decreasing benefits to the predator, likely when the habitat's complexity begins to impede on the predator's visual field and mobility. Additionally, it is important to note that one study did not support this trend: it instead found that all recorded predation events occurred in or near SAV (Annett 1998).

The relationship between SAV density and prey vulnerability is highly species-dependent (Savino and Stein 1989). For example, Ferrari et al. (2014) found that Largemouth Bass feeding efficiency was affected by vegetation density

27 Lazzari (2013) 28 Mazur and Beauchamp (2003) 29 Mazur and Beauchamp (2006) 30 Moore et al. (2013) 31 Munsch et al. (2017) 32 Nightingale et al. (2006) 33 Ono and SimenstadSchool (2014) 46 Tiffan et al. (2016) 34 Petersen and Gadomski (1994) 35 Riley et al. (2015) 36 Rozas and Odum (1988) 37 Sabal et al. (2016)

38 Sammons and Maceina (2006) 39 Savino and Stein (1982)

40 Savino and Stein (1989) 41 Shoup et al. (2003) 42 Southard et al. (2006) 43 Tabor (2001); Tabor et al. (2004) 44 Tabor (2011) 45 Tabor et al. (2017) 47 Tsunoda and Mitsuo (2018) 48 Venter et al. (2008) 49 Vogel and Beauchamp (1999)

only when prey species associated with SAV were considered. Prey species that associate with open water did not use vegetation as a refuge, even in the presence of predators. They were equally vulnerable to predation whether or not SAV was present in the environment (i.e., behavioral differences between prey species will determine the extent to which SAV provides refuge from predation). The authors did find that turbidity provided cover to these open water species and increased the survival of Delta Smelt (Hypomesus transpacificus). Finally, fluctuations in SAV density through both space and time can also significantly affect fish community structure (de Mutsert et al. 2017).

Our literature search term for submerged aquatic vegetation did not return any studies that investigated the relationship between floating aquatic vegetation (FAV) and predator-prev interactions. This may be a crucial data gap, as FAV is widespread in freshwater systems. Species

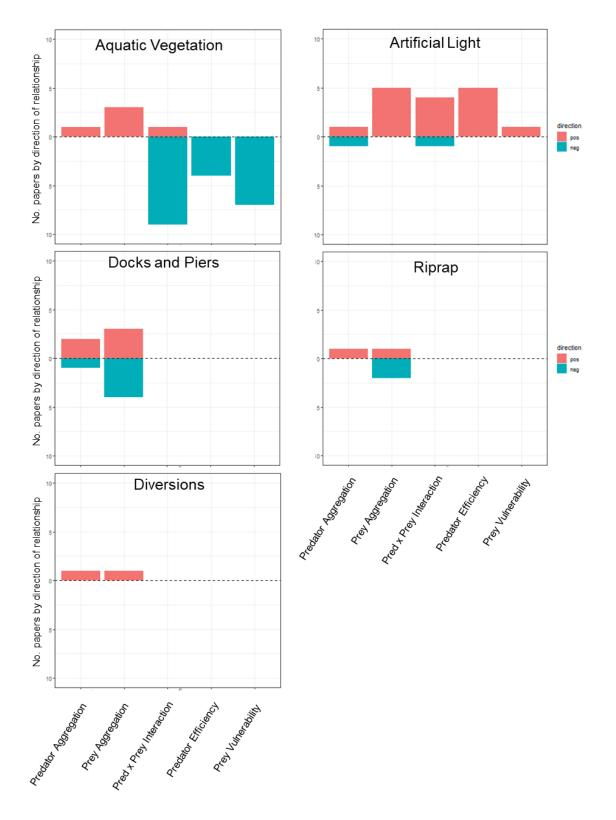


Figure 1 The number of peer-reviewed articles summarized by direction of the relationship between submerged contact points and five different biotic functions: predator aggregations, prey aggregations, frequency of predator and prey interactions, predator hunting efficiency, and prey vulnerability. Only studies that found significant results were included in the analysis.

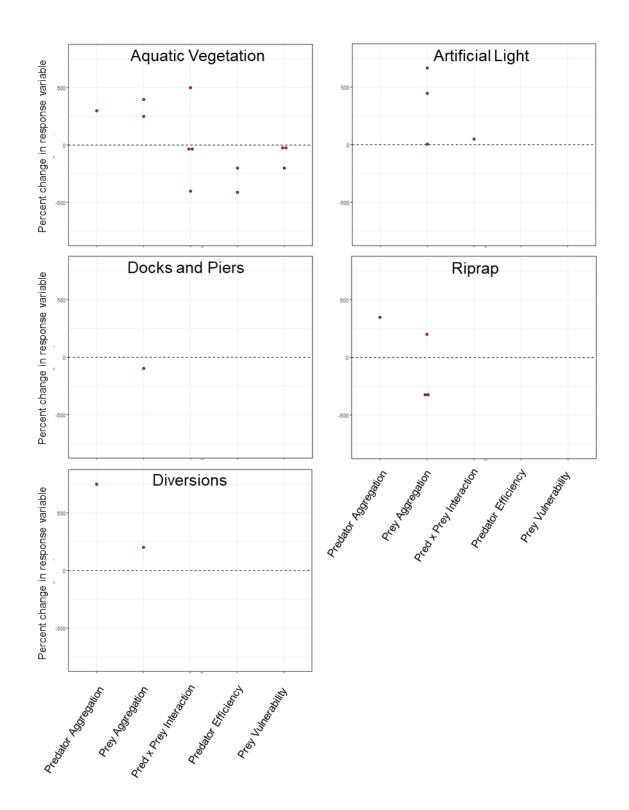


Figure 2 The magnitude of change (%) caused by contact points on five different biotic functions: predator aggregations, prey aggregations, frequency of predator and prey interactions, predator hunting efficiency, and prey vulnerability. Each point represents results from one statistical test within a given study. Only studies that found significant results that included magnitude of change were included in the analysis.

such as water hyacinth (*Eichhornia crassipes*) are a prominent feature in the Delta and may be influencing fish behavior.

Artificial Light

All quantitative and qualitative measurements indicated that artificial lights increased the likelihood of predator success. Light attracted predator and prey aggregations, increased predator and prey interactions, increased predator efficiency and increased prey vulnerability (Figure 1). However, out of the 13 reviewed studies, only four reported the magnitude of the change (Figure 2).

Artificial light is difficult to quantify; it can be high-intensity and focused, such as floodlights on a dock, or it can be muted and dispersed across a large area, as from nearby urbanized areas. One study concluded that predators are more likely to be successful at an illumination threshold of 0.5-1 lux (Mazur and Beauchamp 2003; 2006), which is not much higher than illumination from a full moon. This may suggest that lowintensity, widespread illumination of the night sky could be sufficient to substantially alter the dynamics between visual predators and prey by disrupting natural dark cycles that offer refuge to prey. Indeed, the lunar cycle is understood to structure the migratory, foraging, spawning, and recruitment timing and behavior of many fishes (Nightingale et al. 2006). But the natural nighttime illumination from the moon is diffuse and consistent throughout space, though it varies in intensity on multiple temporal scales. Artificial nighttime lighting interrupts these natural cycles and deprives fish from naturally occurring periods of darkness.

Lights that shine directly on the water can aggregate prey by offering increased foraging opportunities (Becker et al. 2013; Tabor 2001). This may, in turn, attract predators cueing in to higher densities of prey fish. It is unclear if the color of the light influences predation success only one study in our review examined light color, and it was found to be an insignificant factor (Kehayias et al. 2018).

Docks and Piers

There is conflicting evidence on how docks and piers influence predator and prey aggregations (Figure 1). One possibility is that the predator aggregation depends largely on the particular predator species. Specifically, ambush predators may benefit from the decreased light and shelter under docks, while roving predators do not. Some studies found that fishes aggregated near docks but not under them (Moore et al. 2013). However, docks may also be attractive to predator and prey species alike because they increase habitat complexity and provide shelter. Overall, the influence of docks and piers is still unclear and likely to be strongly influenced by the local predator community composition, thereby warranting further research.

Many of the studies on docks and piers focused on juvenile salmonids. Five papers found that large overhead structures impaired the movement of salmonids, either by delaying the timing of their movement until nightfall when shadows cast by the structure were less relevant (Ono and Simenstad 2014) or by causing them to swim around the structure (Kemp et al. 2005; Moore et al. 2013; Munsch et al. 2017; Southard et al. 2006). Although none of these studies directly measured changes in predator interactions associated with disruptions to movement associated with docks, several presume that being pushed into deeper habitat may expose juvenile salmon (and other small, soft-bodied fishes) to increased predation risk.

Riprap

Our review attempted to assess the effects of riprap specifically in the context of armored shorelines. We found only six studies that discussed our criteria in relation to coarse rocky revetment on the banks of rivers or estuaries. This may be, in part, because of the difficulty of defining concise search terms that describe this feature, or that more information on this subject is contained in reports or technical memos that were not found in our review. Of these six studies, four were focused on juvenile salmonids as prey species. Both (Tabor et al. 2017; Tiffan et al. 2016) found about a 3-fold decrease in the abundance of juvenile salmon along armored shorelines

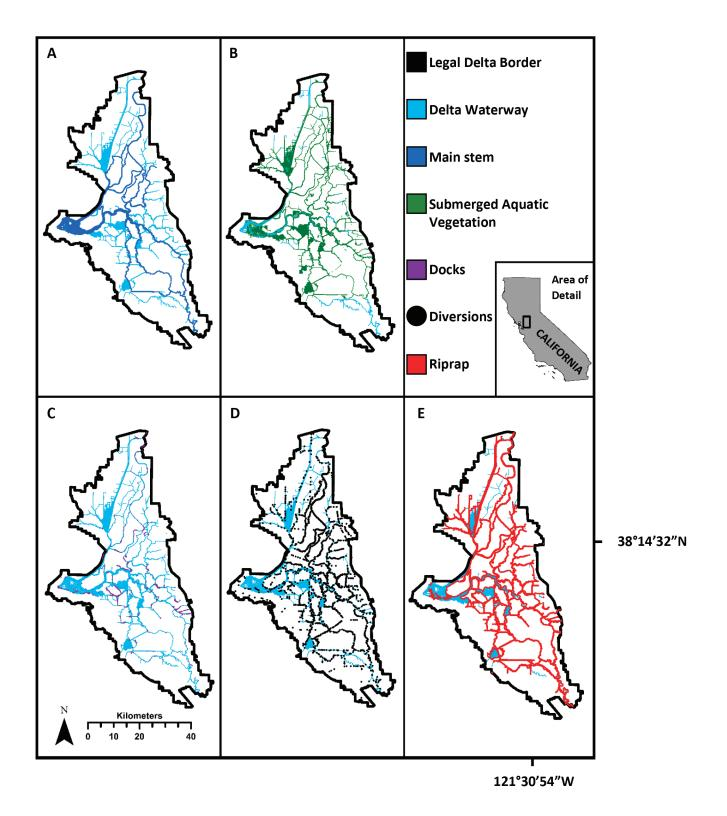
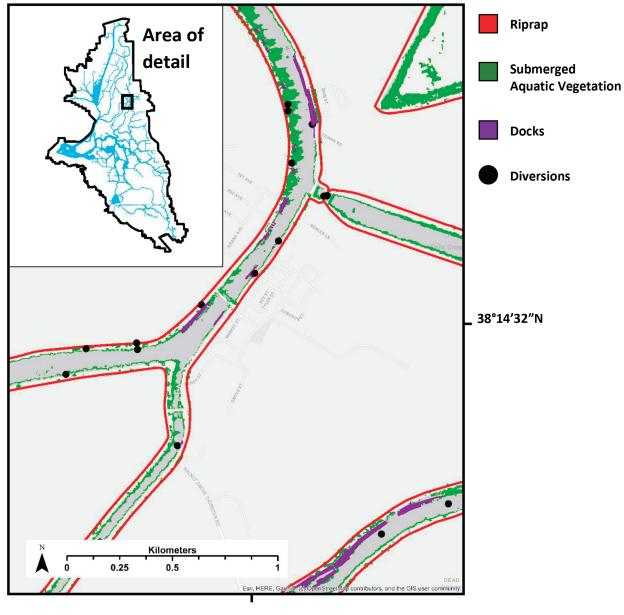


Figure 3 Maps of known contact points within the legal Sacramento–San Joaquin Delta. Map **A** depicts the waterways and mainstem waterways within the Delta. Map **B** shows submerged aquatic vegetation (SAV) distribution. Map **C** displays visible docks and floating houses, and map **D** shows the diversions throughout the Delta. Map **E** displays riprap throughout the Delta.



121°30'54"W

Figure 4 Close-up depicting the different types of potential contact points within the Sacramento–San Joaquin Delta: riprap, submerged aquatic vegetation (SAV), docks, and diversions

compared with naturalized banks with shallower slopes. No studies have directly quantified the difference in predation rates between these habitat types, yet several authors presume that shoreline armoring increases predation of salmonids, either by excluding them from shallow water habitat (Heerhartz and Toft 2015; Tabor et al. 2011) or by increasing abundances of predatory fish such as Smallmouth Bass (Tiffan et al. 2016).

Coarse Woody Debris

Only four papers examined the effects of woody debris on predation, and presented weak and conflicting results. Studies suggest that the relationship between woody debris and piscivory is non-linear, where depending on the size and distribution of wood, it may create refuge for prey (Enefalk et al. 2017) or it may create overlapping habitat with ambush predators (Helmus 2008). None of the four papers in our set discussed woody debris in the context of larger watersheds and estuaries such as the Delta. Since woody debris are a major physical component in many natural freshwater systems, this subject warrants more investigation.

Scour Holes

It is widely assumed that bathymetric features affect fish behavior. However, our review found scant information on the effects of scour holes on predation. One paper (Kinzli and Myrick 2010) presumed that scour holes created by bendway weirs in the Rio Grande may create aggregations of fish that predate on the Silvery Minnow (*Hybognathus amarus*). The limited results from our search for the effects of scour holes on predator-prey interactions or aggregation could be the result of a lack of research on this topic, or an artifact of the difficulty in defining concise search terms that cover large bathymetric features in rivers and estuaries.

Diversions

We found only one study that discussed how water diversion structures affected fish predation. Sabal et al. (2016) found that a low-overhead dam to divert irrigation water aggregated high densities of predatory Striped Bass. The authors presume that the predators cue in on juvenile salmonids that become disoriented after passing through the dam spillway. They measured predation to be higher around this structure than anywhere else within several kilometers. However, these structures are relatively rare compared to bankside diversions or outfall pipes that are ubiquitous in lower-gradient rivers and estuaries such as the Delta. Our intention was to focus on the physical presence of bankside intake pipes that are common in the Delta and how their presence may alter predatorprey interactions. We found no peer-reviewed publications that discussed the influence of these pipes, but there may be more information available in gray literature.

CONTACT POINTS IN THE DELTA

To determine the spatial extent of four types of contact points throughout the Sacramento-San Joaquin Delta, we conducted a spatial analysis to determine the frequency and area of each contact point type using GIS (ESRI ArcGIS 10.4.1). We limited our spatial analysis to SAV, docks, riprap, and diversion (and outfall) pipes because there was no available information on artificial light, coarse woody debris, and scour holes on a Delta-wide scale. To complete this analysis, we compiled GIS layers that were either created for this study or that were assembled by other organizations. The geo-referenced information was then summarized by area and by count for the totality of Delta waterways (https://www. wildlife.ca.qov/Data/GIS), as well as for a subset of mainstem waterways (Figures 3 and 4). We defined mainstem waterways as channels that are frequently used by migrating juvenile Chinook Salmon (Perry et al. 2010): the Sacramento River; Sutter, Steamboat, and Miner sloughs in the North Delta; the North and South forks of the Mokelumne River and Georgiana Slough in the Central Delta; and the San Joaquin River, as well as Old and Middle rivers, in the South Delta.

Information on the extent of SAV in the Delta was acquired from University of California-Davis' 2015 remote-sensed SAV data set (Hestir et al. 2008). Submerged aquatic vegetation covers a substantial portion (~22%) of the Sacramento-San Joaquin Delta as measured by surface area (Table 2) and is present along ~20% of the shoreline (Table 3). The most abundant species are non-native and include Egeria densa, Hydrilla verticillata, and Ludwigia spp. (Ta et al. 2017). These form dense mats that likely impede fish movement and restrict open-water-associated species, such as salmon and Delta Smelt (Hypomesus transpacificus), to the mid-channel. The presence of SAV may have a large-scale effect on other native fishes in cases where it influences predator-prey dynamics. Relatively recent increases of SAV are presumed to be responsible for increases in Black Bass population such as Largemouth Bass (Conrad et al. 2016). In addition to increasing the frequency of predatorprey interactions, increases in SAV coverage in the Delta may be driving a large-scale change in

Contact point	Total count	Total density per linear km	Total area (km²)	% Total area	Main stem count	Main stem density per linear km	Main stem area (km²)	% Main stem area
SAVª	135042	82.50	50.94	22.24%	46845	82.57	18.20	15.77%
Docks ^b	2430	1.48	1.00	0.44%	752	1.33	0.41	0.36%
Diversions ^c	2497	1.53			1241	2.19		
Waterway ^d			229.10				115.42	

 Table 2
 The frequency and area of submerged aquatic vegetation (SAV), docks, and diversions within the Sacramento–

 San Joaquin Delta. Blacked-out boxes indicate calculations are not possible due to type of data.

a. University of California-Davis, created from 2015 remote-sensed SAV data set.

b. University of California-Santa Cruz, created in 2019.

c. California Department of Fish and Wildlife created from Passage Assessment Database (PAD) in 2015.

d. California Department of Fish and Wildlife created from vegetation layer in Geographic Information Center and Chico Research Foundation.

 Table 3
 The length of shoreline that contains riprap and submerged aquatic vegetation throughout the Sacramento–

 San Joaquin Delta. Blacked-out boxes indicate calculations are not possible due type of data.

Contact point	Total shoreline extent (km)	% Total shoreline	Main stem shoreline extent (km)	% Main stem	Distributary shoreline extent (km)	% Distributary
Riprap ^a	1876.84	57.52%	914.17	72.63%	962.67	48.03%
SAV ^b	658.76	20.19%	235.64	18.72%	423.12	21.11%
Shoreline ^c	3262.85		1258.73		2004.12	

a. US Army Corps of Engineers, National Levee Database.

b. University of California-Davis, created from 2015 remote-sensed SAV data set.

c. California Department of Fish and Wildlife created from vegetation layer in Geographic Information Center and Chico Research Foundation.

the food web that supports a growing population of this non-native predatory fish (Brown and Michniuk 2007; Conrad et al. 2016).

Using satellite images from ArcGIS 2016-2017, we created the layer for dock contact points by hand-digitizing polygons around every visible dock and floating house. Many derelict pilings and submerged boats are not visible from satellite images, but may have similar effects. Therefore, our total area estimate is likely a conservative estimate of the extent of these types of structures. Docks cover a smaller portion of the Delta by surface area (0.44% total area) and an even smaller portion of the mainstem channels (0.36%; Table 2). The density of docks per river kilometer is similar between waterway types, but dock size was both larger and more variable in the mainstem channels ($M = 609 \text{ m}^2$, $SD = 1446 \text{ m}^2$) than in the distributaries (M = 320 m^2 , SD = 97 m^2). This is most likely results from the varied uses of docks in the mainstem (both residential and

commercial), while the docks in the distributaries were smaller, most likely for residential uses. It is possible that docks are affecting the migration of juvenile salmon in their migratory corridors and exposing them to increased predation risk. Southard et al. (2006) found that large ferry terminals impaired juvenile salmon movement along shorelines in Puget Sound because of the light contrast caused by the edge of the dock. Most large docks have bright lights that cast an underwater shadow at night, which may also affect fish activity. Docks are common and distributed throughout the Delta, but any efforts to understand their effect on fish predation should also focus on modifications that could be made to reduce their effect. Most docks and piers are either privately owned, or used for important human activities, so their removal in most cases would be contentious.

Most of the Delta channels are leveed and armored with large riprap. On the National

Levee Database from the US Army Corps of Engineers (*https://levees.sec.usace.army.mil/#/*), we found a comprehensive data set of leveed banks throughout the entire legal Delta. Riprap covered at least 57% of channel edges in the Delta (Table 3). With 73% of the mainstem channels leveed, there are very few places within the mainstem channels where the bank is not heavily modified to prevent scouring or flooding. Delta waterways have a cross-sectional "U" shape, with steep slopes and a uniform bottom. This severely limits the amount of shallow water habitat that small fish can access as refuge from predators. High densities of SAV along the banks may exacerbate the exclusion of species such as salmon from the limited shallow-bank margin habitat and increase their exposure to predatory fish such as Striped Bass, which are predominantly in the center of the river channel (Michel et al. 2018).

The water diversion data set was acquired from the Passage Assessment Database (PAD; https:// *nrm.dfg.ca.gov/PAD/Default.aspx*) compiled by the California Department of Fish and Wildlife. There are nearly 2,500 bankside diversion structures, over 90% of which have unscreened pipe intakes (Table 2). Local resource managers are concerned that these may increase predation opportunities for large fish by entraining small prey that aren't strong enough to swim against the flow (Grossman et al. 2013). Because the pipes are typically distinct features from otherwisehomogenous riprap bank habitat, even when they are not operational they may also aggregate predators or prey. However, our literature review found few studies that assessed the effect of water diversions on fish predation, so these relationships are largely theorized.

There are currently no reliable geo-referenced data of artificial illumination in the Delta. However, shoreline development is common along the mainstem of the Sacramento and San Joaquin rivers. The Delta is likely to be negatively affected by disruptions to natural light cycles and warrants surveys to inventory the number and intensity of lights along its banks.

CONCLUSIONS

Predator-prey dynamics are mediated by physical, chemical, and biological factors. The relationship between habitat features and predation interactions is complex and species-ecological system specific. Thus, restoration actions aimed at improving native fish populations by altering the physical habitat of rivers and estuaries must consider the existing literature and local habitat and species compositions. This literature review can guide future areas of research and attention, and, ultimately, potential remediation options.

Our literature review indicates that SAV and artificial illumination greatly influence fish predation in freshwater ecosystems worldwide. The effect of these habitat features is speciesand context-dependent, and given the vast spatial extent of SAV and artificial illumination in the Central Valley, they are both important future avenues of research. Currently, there is no inventory of areas subject to artificial illumination in the Delta, let alone any regulations in place to minimize the effect of artificial illumination on wildlife. And, at present, most efforts to control SAV are focused on clearing channels for boat navigation. There may be opportunities to discover new tools for fisheries management through developing methods to reduce or alter SAV distribution.

Urban and shoreline development will inexorably lead to further increases in nighttime lighting. And, as sea levels rise, shifting climatic conditions and new invasions will likely result in changes to the distribution and density of SAV (McKee et al. 2012). Even if controlling SAV and reducing lighting are intractable issues, quantifying their effect on species of management concern will be valuable for forecasting future population trends.

The absence of studies that describe the effects of other types of contact points on fish predation does not necessarily indicate that they are not important. For example, we found no studies that discussed the effects of FAV on predatorprey dynamics. However, given the relationship between similar habitat features such as SAV and large woody debris (LWD), future efforts to understand how FAV influences the interaction of fishes in the Delta are warranted. Quantifying how physical features influence the contact between two organisms is difficult because effects may be indirect and have multiple components (e.g., a dock may affect underwater lighting as well as local hydrodynamics). Similarly, a lack of significant results in studies does not necessarily mean that a contact point is not an important factor on predation dynamics. Effects on fish behavior may be difficult to measure directly because they are not discrete points in space, and may or may not have a linear effect on behavior (e.g., riprap often extends along shorelines for miles and is confounded by other bathymetric features such as slope steepness and depth). Additionally, research on the subject may have been ancillary to a different question and therefore may not have been designed to isolate the effect. Directed studies will provide more nuanced insight on the effect that different contact points have on predator-prey dynamics.

Furthermore, while it is important to understand the individual influence of each type of contact point on predator-prey interactions, fish may often interact with multiple contact points in a small area (Figure 4). Thus, it is important to also understand the compounding and interacting effects of multiple contact points (e.g., aquatic vegetation surrounding a dock with a light).

Management actions that modify physical features to improve native fish populations in the Delta must consider both the magnitude of influence of any given contact point, and potential reduction in predation associated with the action. For example, although several studies have shown that docks and piers significantly affect juvenile salmon migration (Moore et al. 2013; Southard et al. 2006), these structures are relatively sparse within the main migratory pathways in the Delta, and we hypothesize that their removal might have limited effect on salmonid populations. Because salmon migrate primarily at night (Chapman et al. 2013), we believe that an assessment of nighttime lighting in the Delta would be a worthwhile avenue for future research. Submerged aquatic vegetation and associated predatory centrarchid populations

(Conrad et al. 2016) are prevalent throughout hundreds of kilometers of salmon migration corridors. Salmon are more likely to be found in margin habitats without SAV than in those with sparse or dense SAV (Simenstad et al. 1999). If the widespread proliferation of SAV is excluding them from littoral margins of waterways, it may be indirectly subjecting them to increased predation pressure by pelagic predators such as Striped Bass (Grimaldo et al. 2000). There is limited information available to estimate how SAV removal would affect salmon predation in the Delta. And without those estimates, it's impossible to determine if SAV removals will have a population-level effect. Thus, given the large spatial extent of SAV, the subject deserves future research.

The Central Valley rivers and the Delta have been irreversibly modified to serve human needs such as land reclamation and water distribution. However, there is considerable interest in funding habitat restoration projects that will improve native fish populations within the confines of a highly altered landscape. The relationships between human habitat alterations and wild organisms are still mostly unknown. Pairing literature reviews with spatial data sets can be an objective way to prioritize research in areas that are currently data-poor. In collaboration with government agencies and stakeholder groups, the authors are currently designing studies to further our understanding of how contact points affect interactions between salmon and their predators in the Central Valley.

ACKNOWLEDGEMENTS

We would like to thank Alison Collins and Corey Phillis for encouraging us to conduct this review and for providing feedback on the manuscript. Water diversion and SAV data sets were provided by CADFW and UC Davis respectively. This study was funded by The Metropolitan Water District of Southern California under funding agreement 182689 to the University of California–Santa Cruz. Additional resources were provided by the National Marine Fisheries Service–Southwest Fisheries Science Center.

REFERENCES

- Able KW, Grothues TM, Kemp IM. 2013. Fine-scale distribution of pelagic fishes relative to a large urban pier. Marine Ecol Prog Ser. [accessed 2019 Jan 7];476:185-198. https://doi.org/10.3354/meps10151
- Allouche S. 2002. Nature and functions of cover for riverine fish. B Fr Peche Piscic. [accessed 2019 Jan 7];(365-66):297-324.

https://doi.org/10.1051/kmae:2002037

Anderson O. 1984. Optimal foraging by Largemouth Bass in structured environments. Ecology. [accessed 2019 Jan 9];65(3):851-861.

https://doi.org/10.2307/1938059

Annett CA. 1998. Hunting behavior of Florida Largemouth Bass, *Micropterus salmoides floridanus*, in a channelized river. Environ Biol Fishes. [accessed 2019 Jan 9];53(1):75-87.

https://doi.org/10.1023/a:1007419902535

- Baras E, Nindaba J. 1999. Seasonal and diel utilisation of inshore microhabitats by larvae and juveniles of *Leuciscus cephalus* and *Leuciscus leuciscus*. Environ Biol Fish. [accessed 2019 Jan 14];56(1-2):183-197. https://doi.org/10.1023/a:1007594932734
- Barwick RD, Kwak TJ, Noble RL, Barwick DH. 2004. Fish populations associated with habitat-modified piers and natural woody debris in Piedmont Carolina reservoirs. N Am J Fish Manag. [accessed 2019 Jan 7];24(4):1120-1133. https://doi.org/10.1577/m03-094.1
- Becker A, Whitfield AK, Cowley PD, Jarnegren J, Naesje TF. 2013. Potential effects of artificial light associated with anthropogenic infrastructure on the abundance and foraging behaviour of estuaryassociated fishes. J Appl Ecol. [accessed 2019 Jan 7];50(1):43-50.

https://doi.org/10.1111/1365-2664.12024

- Bettoli PW, Maceina MJ, Noble RL, Betsill RK. 1992. Piscivory in Largemouth Bass as a function of aquatic vegetation abundance. N Am J Fish Manag. [accessed 2019 Jan 7];12(3):509-516. https://doi. org/10.1577/1548-8675(1992)012<0509:PILBAA>2.3 .C0;2
- Brown LR, Michniuk D. 2007. Littoral fish assemblages of the alien-dominated Sacramento-San Joaquin Delta, California, 1980–1983 and 2001–2003. Estuaries Coasts. [accessed 2019 Mar 21];30(1):186– 200. https://doi.org/10.1007/BF02782979

- Buchanan RA, Skalski JR, Brandes PL, Fuller A. 2013. Route use and survival of juvenile Chinook Salmon through the San Joaquin River Delta. N Am J Fish Manag. [accessed 2019 Mar 21];33(1):216-229. https://doi.org/10.1080/02755947.2012.728178
- Buckel JA, Stoner AW. 2000. Functional response and switching behavior of young-of-the-year piscivorous bluefish. J Exp Mar Biol Ecol. [accessed 2019 Jan 8];245(1):25-41.

https://doi.org/10.1016/s0022-0981(99)00155-0

Camp EV, Gwinn DC, Pine WE, Frazer TK. 2012. Changes in submersed aquatic vegetation affect predation risk of a common prey fish Lucania parva (*Cyprinodontiformes: Fundulidae*) in a spring-fed coastal river. Fisheries Manag Ecol. [accessed 2019 Jan 8];19(3):245-251.

https://doi.org/10.1111/j.1365-2400.2011.00827.x

Cerri RD. 1983. The effect of light intensity on predator and prey behaviour in cyprinid fish: factors that influence prey risk. Anim Behav. [accessed 9 Jan 2019];31(3):736-742.

https://doi.org/10.1016/S0003-3472(83)80230-9

Chacin DH, Stallings CD. 2016. Disentangling fineand broad-scale effects of habitat on predator-prey interactions. J Exp Mar Biol Ecol. [accessed 2019 Jan 8];483:10-19.

https://doi.org/10.1016/j.jembe.2016.05.008

Chapman ED, Hearn AR, Michel CJ, Ammann AJ, Lindley ST, Thomas MJ, Sandstrom PT, Singer GP, Peterson ML, MacFarlane RB. 2013. Diel movements of out-migrating Chinook Salmon (*Oncorhynchus tshawytscha*) and Steelhead Trout (*Oncorhynchus mykiss*) smolts in the Sacramento/San Joaquin watershed. Environ Biol Fishes. [accessed 2019 Mar 21];96(2-3):273-286.

https://doi.org/10.1007/s10641-012-0001-x

- Conrad JL, Bibian AJ, Weinersmith KL, De Carion D, Young MJ, Crain P, Hestir EL, Santos MJ, Sih A. 2016. Novel species interactions in a highly modified estuary: association of Largemouth Bass with Brazilian waterweed Egeria densa. Trans Am Fish Soc. [accessed 2018 Sep 19];145(2):249-263. https://doi.org/10.1080/00028487.2015.1114521
- de Mutsert K, Cowan JH. 2012. A before-aftercontrol-impact analysis of the effects of a Mississippi River freshwater diversion on estuarine nekton in Louisiana, USA. Estuaries Coasts. [accessed 9 Jan 2019];35(5):1237-1248. https://doi.org/10.1007/s12237-012-9522-y

- de Mutsert K, Sills A, Schlick CJC, Jones RC. 2017. Successes of restoration and its effect on the fish community in a freshwater tidal embayment of the Potomac River, USA. Water. [accessed 2019 Jan 7];9(6). *https://doi.org/10.3390/w9060421*
- Dudgeon D, Arthington AH, Gessner MO, Kawabata Z-I, Knowler DJ, Lévêque C, Naiman RJ, Prieur-Richard A-H, Soto D, Stiassny MLJ et al. 2006. Freshwater biodiversity: importance, threats, status and conservation challenges. Biol Rev. [accessed 2019 Jan 7];81(2):163-182.

https://doi.org/10.1017/s1464793105006950

- Enefalk A, Watz J, Greenberg L, Bergman E. 2017. Winter sheltering by juvenile Brown Trout (*Salmo trutta*) – effects of stream wood and an instream ectothermic predator. Freshwater Biol. [accessed 2019 Jan 7];62(1):111-118. *https://doi.org/10.1111/fwb.12854*
- Ferrari MCO, Ranaker L, Weinersmith KL, Young MJ, Sih A, Conrad JL. 2014. Effects of turbidity and an invasive waterweed on predation by introduced Largemouth Bass. Environ Biol Fishes. [accessed 2019 Jan 8];97(1):79-90.

https://doi.org/10.1007/s10641-013-0125-7

- Floyd EY, Churchwell R, Cech JJ. 2007. Effects of water velocity and trash rack architecture on juvenile fish passage and interactions: a simulation. Trans Am Fisheries Soc. [accessed 2019 Jan 8];136(5):1177-1186. https://doi.org/10.1577/t06-048.1
- Gotceitas V, Colgan P. 1987. Selection between densities of artificial vegetation by young bluegills avoiding predation. Trans Am Fish Society. [accessed 2019 Jan 22];116(1):40-49. https://doi. org/10.1577/1548-8659%281987%29116%3C40%3As bdoav%3E2.0.co%3B2
- Gregory R, Colin D. 1996. The effects of turbidity and vegetation on the risk of juvenile salmonids, *Oncorhynchus spp.*, to predation by adult Cutthroat Trout, *O. Clarkii*. Environ Biol Fishes. [accessed 2019 Jan 31];47:279-288.

https://doi.org/10.1007/BF00000500

Grimaldo L, Peregrin C, Miller R. 2000. Examining the relative predation risks of juvenile Chinook Salmon in shallow water habitat: the effect of submerged aquatic vegetation. Interagency Ecological Program Newsletter. 13(4):57-61.

- Grossman G, Essington T, Johnson B, Miller J, Monsen N, Pearsons T. 2013. Effects of fish predation on salmonids in the Sacramento River-San Joaquin Delta and associated ecosystems. California Department of Fish and Wildlife. Available from: http://deltacouncil.ca.gov/docs/effects-fish-predationsalmonids-sacramento-river-san-joaquin-delta-andassociated-ecosystems
- Grossman GD. 2016. Predation on fishes in the Sacramento–San Joaquin Delta: current knowledge and future directions. San Franc Estuary Watershed Sci. [accessed 2018 Sep 19];14(2).

https://doi.org/10.15447/sfews.2016v14iss2art8

Grothues TM, Rackovan JL, Able KW. 2016. Modification of nektonic fish distribution by piers and pile fields in an urban estuary. J Exp Mar Biol Ecol. [accessed 2019 Jan 8];485:47-56. https://doi.org/10.1016/j.jembe.2016.08.004

Hansen AG, Beauchamp DA, Schoen ER. 2013. Visual prey detection responses of piscivorous trout and salmon: effects of light, turbidity, and prey size.
Trans Am Fish Soc. [accessed 2019 Jan 8];142(3):854-867. https://doi.org/10.1080/00028487.2013.785978

Heerhartz SM, Toft JD. 2015. Movement patterns and feeding behavior of juvenile salmon (*Oncorhynchus spp.*) along armored and unarmored estuarine shorelines. Environ Biol Fish. [accessed 2019 Jan 8];98(6):1501-1511.

https://doi.org/10.1007/s10641-015-0377-5

Helmus M, Sass, G. 2008. The rapid effects of a wholelake reduction of coarse woody debris on fish and benthic macroinvertebrates. Freshwat Biol. [accessed 2019 Mar 14];53(1423-1433).

https://doi.org/10.1111/j.1365-2427.2008.01974.x

Hestir EL, Khanna S, Andrew ME, Santos MJ, Viers JH, Greenberg JA, Rajapakse SS, Ustin SL. 2008. Identification of invasive vegetation using hyperspectral remote sensing in the California delta ecosystem. Remote Sens Environ. [accessed 2019 Mar 27];112(11):4034-4047.

https://doi.org/10.1016/j.rse.2008.01.022

Jorgensen JC, McClure MM, Sheer MB, Munn NL. 2013. Combined effects of climate change and bank stabilization on shallow water habitats of Chinook Salmon. Conserv Biol. [accessed 2019 Jan 8];27(6):1201-1211. https://doi.org/10.1111/cobi.12168

- Kehayias G, Tzavali A, Gini M, Michopoulou E, Tsounis L. 2018. Fish predation in the proximity of purse seine fishing lights: the case of *Atherina boyeri* (actinopterygii: Atheriniformes: Atherinidae) in a Greek lake. Acta Ichthyol Piscat. [accessed 2019 Jan 8];48(1):51-60. *https://doi.org/10.3750/aiep/02329*
- Kemp PS, Gessel MH, Williams JG. 2005. Seaward migrating subyearling Chinook Salmon avoid overhead cover. J Fish Biol. [accessed 2019 Jan 8];67(5):1381-1391.

https://doi.org/10.1111/j.0022-1112.2005.00833.x

- Kinzli KD, Myrick CA. 2010. Bendway weirs: could they create habitat for the endangered Rio Grande Silvery Minnow. River Res Appl. [accessed 2019 Jan 8];26(7):806-822. https://doi.org/10.1002/rra.1277
- Kornis MS, Breitburg D, Balouskus R, Bilkovic DM, Davias LA, Giordano S, Heggie K, Hines AH, Jacobs JM, Jordan TE et al. 2017. Linking the abundance of estuarine fish and crustaceans in nearshore waters to shoreline hardening and land cover. Estuaries Coasts. [accessed 2019 Jan 7]; 40(5):1464-1486. https://doi.org/10.1007/s12237-017-0213-6
- Lazzari M. 2013. Use of submerged aquatic vegetation by young-of-the-year gadoid fishes in Maine estuaries. J Appl Ichthyol. [accessed 2019 Jan 7];29(2):404-409. https://doi.org/10.1111/jai.12048
- Mazur MM, Beauchamp DA. 2003. A comparison of visual prey detection among species of piscivorous salmonids: effects of light and low turbidities.
 Environ Biol Fish. [accessed 2019 Jan 8];67(4):397-405. https://doi.org/10.1023/a:1025807711512
- Mazur MM, Beauchamp DA. 2006. Linking piscivory to spatial-temporal distributions of pelagic prey fishes with a visual foraging model. J Fish Biol. [accessed 2019 Jan 8];69(1):151-175.

https://doi.org/10.1111/j.1095-8649.2006.01075.x

McKee K, Rogers K, Saintilan N. 2012. Response of salt marsh and mangrove wetlands to changes in atmospheric CO2, climate, and sea level. In: Middleton, BA, editor. 2012. Global change and the function and distribution of wetlands. Dordrecht (NY): Springer. p. 63-96.

Meybeck M. 2003. Global analysis of river systems: from earth system controls to anthropocene syndromes. Philos T R Soc B. [accessed 2019 Sep 12];358(1440):1935-1955.

https://doi.org/10.1098/rstb.2003.1379

Michel CJ, Ammann AJ, Lindley ST, Sandstrom PT, Chapman ED, Thomas MJ, Singer GP, Klimley AP, MacFarlane RB. 2015. Chinook Salmon outmigration survival in wet and dry years in California's Sacramento River. Can J Fish Aquatic Sci. [accessed 2019 March 21];72(11):1749-1759.

https://doi.org/10.1139/cjfas-2014-0528

- Michel CJ, Smith JM, Demetras NJ, Huff DD, Hayes SA. 2018. Non-native fish predator density and molecular-based diet estimates suggest differing impacts of predator species on juvenile salmon in the San Joaquin River, California. San Franc Estuary Watershed Sci. [accessed 2019 Mar 23];16(4). https://doi.org/10.15447/sfews.2018v16iss4art3
- Moore M, Berejikian BA, Tezak EP. 2013. A floating bridge disrupts seaward migration and increases mortality of Steelhead smolts in Hood Canal, Washington state. PLOS One. [accessed 2019 Jan 9];8(9):e73427.

https://doi.org/10.1371/journal.pone.0073427

Munsch SH, Cordell JR, Toft JD. 2017. Effects of shoreline armouring and overwater structures on coastal and estuarine fish: opportunities for habitat improvement. J Appl Ecol. [accessed 2019 Jan 8];54(5):1373-1384.

https://doi.org/10.1111/1365-2664.12906

- Nightingale B, Longcore T, Simenstad CA. 2006. Artificial night lighting and fishes. In: Rich C, Longcore T, editors. Ecological consequences of artificial night lighting. Washington (DC): Island Press. p. 257-276.
- Ono K, Simenstad CA. 2014. Reducing the effect of overwater structures on migrating juvenile salmon: an experiment with light. Ecol Eng. [accessed 2019 Jan 8];71:180-189.

https://doi.org/10.1016/j.ecoleng.2014.07.010

- Perry RW, Skalski JR, Brandes PL, Sandstrom PT, Klimley AP, Ammann A, MacFarlane B. 2010. Estimating survival and migration route probabilities of juvenile Chinook Salmon in the Sacramento–San Joaquin River Delta. N Am J Fish Manag. [accessed 2019 Mar 21];30(1):142-156. https://doi.org/10.1577/M08-200.1
- Petersen JH, Gadomski DM. 1994. Light-mediated predation by northern squawfish on juvenile Chinook Salmon. J Fish Biol. [accessed 2019 Jan 8];45:227-242.

https://doi.org/10.1111/j.1095-8649.1994.tb01095.x

Riley WD, Davison PI, Maxwell DL, Newman RC, Ives MJ. 2015. A laboratory experiment to determine the dispersal response of Atlantic Salmon (*Salmo salar*) fry to street light intensity. Freshwater Biol. [accessed 2019 Jan 7];60(5):1016-1028. https://doi.org/10.1111/fwb.12568

Rozas LP, Odum WE. 1988. Occupation of submerged aquatic vegetation by fishes: testing the roles of food and refuge. Oecologia. [accessed 2019 Jan 22];77(1):101-106. https://doi.org/10.1007/BF00380932

Sabal M, Hayes S, Merz J, Setka J. 2016. Habitat alterations and a nonnative predator, the Striped Bass, increase native Chinook Salmon mortality in the Central Valley, California. N Am J Fish Manag. [accessed 2019 Jan 8];36(2):309-320.

https://doi.org/10.1080/02755947.2015.1121938

Sammons SM, Maceina MJ. 2006. Changes in diet and food consumption of Largemouth Bass following large-scale *Hydrilla* reduction in Lake Seminole, Georgia. Hydrobiologia. [accessed 2019 Jan 8];560:109-120.

https://doi.org/10.1007/s10750-005-1163-8

Savino JF, Stein RA. 1982. Predator-prey interaction between Largemouth Bass and bluegills as influenced by simulated, submersed vegetation. Trans Am Fish Soc. [accessed 2019 Jan 9];111(3):255-266. https://doi.org/10.1577/1548-8659%281982%29111%3C255%3Apiblba%3E2.0.co %3B2

Savino JF, Stein RA. 1989. Behavioural interactions between fish predators and their prey: effects of plant density. Anim Behav. [accessed 2019 Jan 9];37:311-321.

https://doi.org/10.1016/0003-3472(89)90120-6

- Shoup DE, Carlson RE, Heath RT. 2003. Effects of predation risk and foraging return on the diel use of vegetated habitat by two size-classes of bluegills. Trans Am Fish Soc. [accessed 2019 Jan 8];132(3):590-597. https://doi.org/10.1577/1548-8659(2003)132%3C0590:EOPRAF%3E2.0. C0;2
- Simenstad CA, Toft JD, Higgins H, Cordell JR, Orr M, Williams P, Grimaldo L, Hymanson Z, Reed D. 1999. Preliminary results from the Sacramento-San Joaquin Delta breached levee wetland study (breach). Interagency Ecological Program Newsletter. 12(4):15-21.

Southard S, Thom R, Williams G, Toft J, May C, McMichael G, Vucelick J, Newell J, Southard J.
2006. Impacts of ferry terminals on juvenile salmon movement along Puget Sound shorelines. Richland (WA): Battelle–Pacific Northwest Division. Report PNWD-3647. [accessed 2019 Jan 9]. Available from: https://waterpower.pnnl.gov/jsats/pdf/PNWD-3647.pdf

Ta J, Anderson LW, Christman MA, Khanna S, Kratville D, Madsen JD, Moran PJ, Viers JH. 2017. Invasive aquatic vegetation management in the Sacramento–San Joaquin River Delta: status and recommendations. San Franc Estuary Watershed Sci. [accessed 2019 Mar 22];15(4).

https://doi.org/10.15447/sfews.2017v15iss4art5

- Tabor R, Brown G, Hird A, Hager S. 2001. The effect of light intensity on predation of Sockeye Salmon fry by cottids in the Cedar River. Lacey (WA): U.S. Fish and Wildlife Service, Western Washington Office, Fisheries and Watershed Assessment Division. [accessed 2019 Jan 9]; Available from: https://www. fws.gov/wafwo/fisheries/Publications/FP140.pdf
- Tabor RA, Bell ATC, Lantz DW, Gregersen CN, Berge HB, Hawkins DK. 2017. Phototaxic behavior of subyearling salmonids in the nearshore area of two urban lakes in western Washington state. Trans Am Fish Soc. [accessed 2019 Jan 8];146(4):753-761. https://doi.org/10.1080/00028487.2017.1305988
- Tabor RA, Brown GS, Luiting VT. 2004. The effect of light intensity on Sockeye Salmon fry migratory behavior and predation by cottids in the Cedar River, Washington. N Am J Fish Manag. [accessed 2019 Jan 9];24(1):128-145. *https://doi.org/10.1577/M02-095*
- Tabor RA, Fresh KL, Piaskowski RM, Gearns HA, Hayes DB. 2011. Habitat use by juvenile Chinook Salmon in the nearshore areas of Lake Washington: effects of depth, lakeshore development, substrate, and vegetation. N Am J Fish Manag. [accessed 2019 Jan 9];31(4):700-713.

https://doi.org/10.1080/02755947.2011.611424

- Tiffan KF, Hatten JR, Trachtenbarg DA. 2016. Assessing juvenile salmon rearing habitat and associated predation risk in a Lower Snake River Reservoir. River Res Appl. [accessed 2019 Jan 8];32(5):1030-1038. https://doi.org/10.1002/rra.2934
- Tsunoda H, Mitsuo Y. 2018. Variations in piscivory of invasive Largemouth Bass *Micropterus salmoides* associated with pond environments. Limnology. [accessed 2019 Jan 9];19:271-276. http://doi.org/10.1007/s10201-018-0544-4

Venter O, Grant JW, Noel MV, Kim J-w. 2008. Mechanisms underlying the increase in young-ofthe-year Atlantic Salmon (*Salmo salar*) density with habitat complexity. Can J Fish Aquat Sci. [accessed 2019 Jan 9];65(9):1956-1964.

https://doi.org/10.1139/F08-106

Vogel JL, Beauchamp DA. 1999. Effects of light, prey size, and turbidity on reaction distances of Lake Trout (*Salvelinus namaycush*) to salmonid prey. Can J Fish Aquat Sci. [accessed 2019 Jan 8];56(7):1293-1297. https://doi.org/10.1139/cjfas-56-7-1293